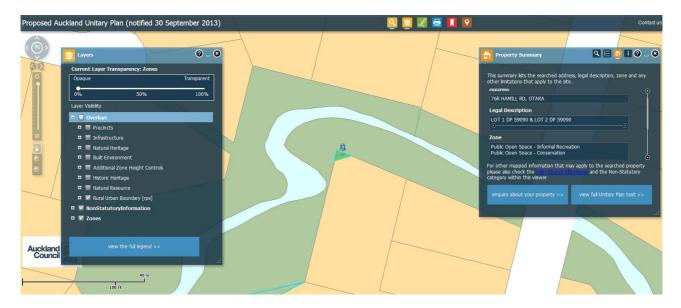


Subject Site (if applicable)	ESPLND RES 206 Oakland Road
Legal Description (if applicable)	LOT 1 DP 17458 LOT 14 DP 22402 LOT 4 DP 87304 LOT 3 DP 158839 - RES RESERVES LOT 3 DP 108164 - ESP RES BLK III DRURY SD DP 22402-(2023 M2)
Description of change	Change zoning of this to POS – informal recreation



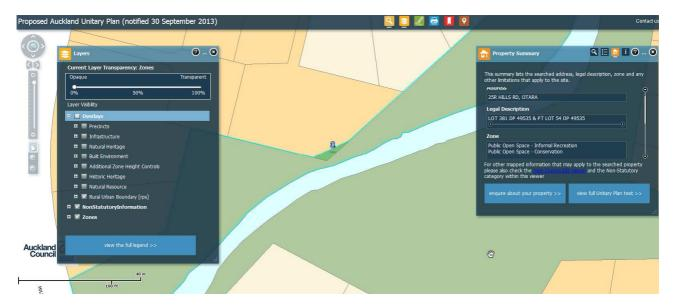


Subject Site (if applicable)	76R HAMILL RD, OTARA
Legal Description (if applicable)	LOT 1 DP 59090 & LOT 2 DP 59090
Description of change	Change zoning of this to POS – informal recreation



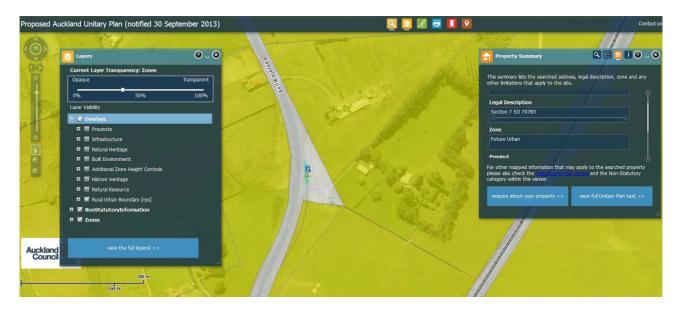


Subject Site (if applicable)	Near 48 Williams Crescent, Otara
Legal Description (if applicable)	PT Lot 54 DP 49535
Description of change	Change zoning of this to POS – informal recreation





Subject Site (if applicable)	Near 933 Paerata Road, Pukekohe
Legal Description (if applicable)	Section 7 SO 70783
Description of change	Change zoning of this to 'road'






Rule or Section of Unitary Plan	MAPS - OVERLAY
Subject Site (if applicable)	1/555 Grande Vue Road, Hill Park
Legal Description (if applicable)	PT LOT 18 DP 12985
Description of change	Remove the Built Environment: Additional Subdivision Controls - Manurewa 750m2 overlay from this site



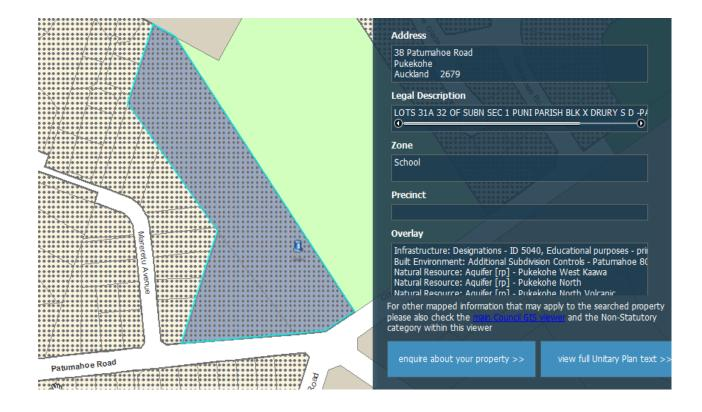


Rule or Section of Unitary Plan	MAPS - OVERLAY
Subject Site (if applicable)	35 Paparata Road, Bombay
Legal Description (if applicable)	PT ALLOT 13 MANGATAWHIRI PSH & PT LOT 1 DP 35179 LOTS 5-6 DP 7 SO 46474
Description of change	Remove the Built Environment: Additional Subdivision Controls - Bombay 800m2 overlay from this site





Rule or Section of Unitary Plan	MAPS - OVERLAY
Subject Site (if applicable)	38 Patumahoe Road, Pukekohe
Legal Description (if applicable)	LOTS 31A 32 OF SUBN SEC 1 PUNI PARISH BLK X DRURY S D - PATUMAHOE SCHOOL-
Description of change	Remove the Built Environment: Additional Subdivision Controls - Patumahoe 800m2 overlay from this site



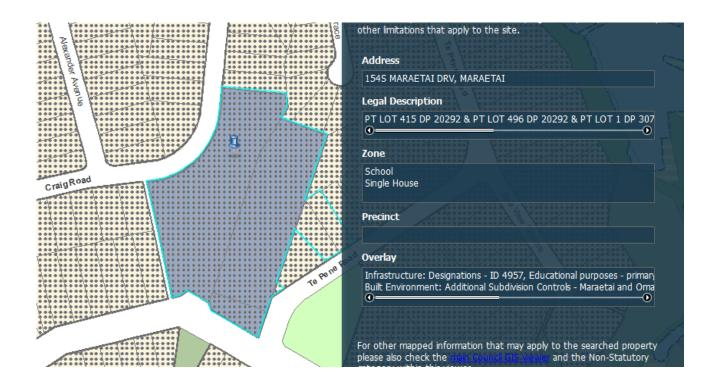


Rule or Section of Unitary Plan	MAPS - OVERLAY
Subject Site (if applicable)	72 George Crescent, Pukekohe
Legal Description (if applicable)	LOTS 4 5 6 7 8 9 DEEDS PLAN WHAU 81 & ALSO PT ALLOT 9 PUKEKOHE PSH BLK XV
Description of change	Remove the Built Environment: Additional Subdivision Controls - Buckland 800m2 overlay from this site



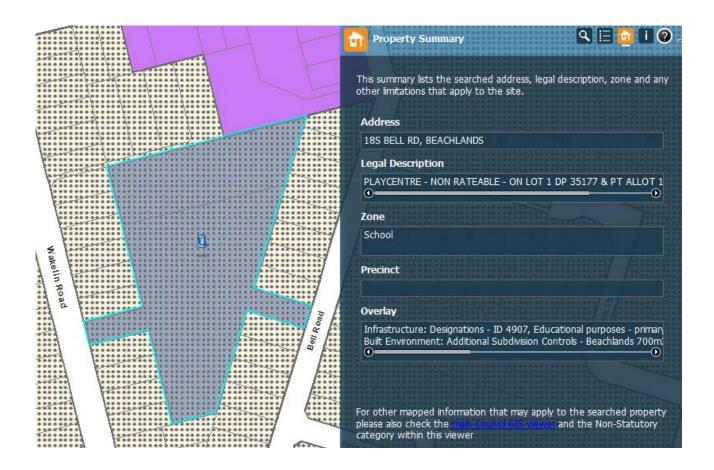


Rule or Section of Unitary Plan	MAPS - OVERLAY
Subject Site (if	154S MARAETAI DRV, MARAETAI
applicable)	
Legal Description (if	PT LOT 415 DP 20292 & PT LOT 496 DP 20292 & PT LOT 1 DP
applicable)	30738 & PT LOT DP 1919 & PT LOT 1 DP 46586 & LOT 2 DP 46586
	& LOT 3 DP 46586
Description of change	Remove the Built Environment: Additional Subdivision Controls -
	Maraetai and Omana Beach 700m2 from this site



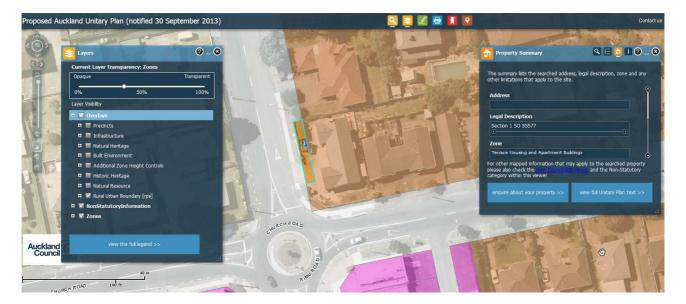


Rule or Section of Unitary Plan	MAPS - OVERLAY
Subject Site (if applicable)	18S BELL RD, BEACHLANDS
Legal Description (if applicable)	SCHOOL - NON RATEABLE - ON LOT 1 DP 35177 & PT ALLOT 17 PAKURANGA PSH
Description of change	Remove the Built Environment: Additional Subdivision Controls - Beachlands 700m2 from this site



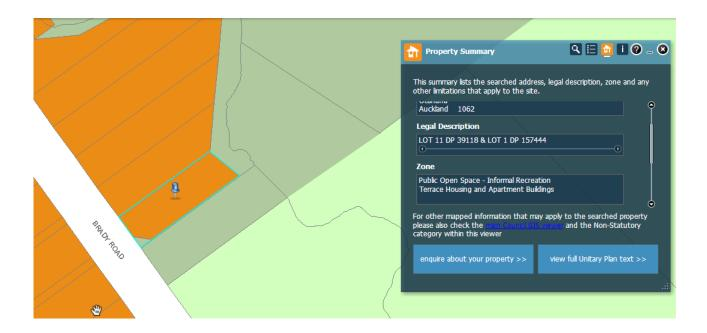


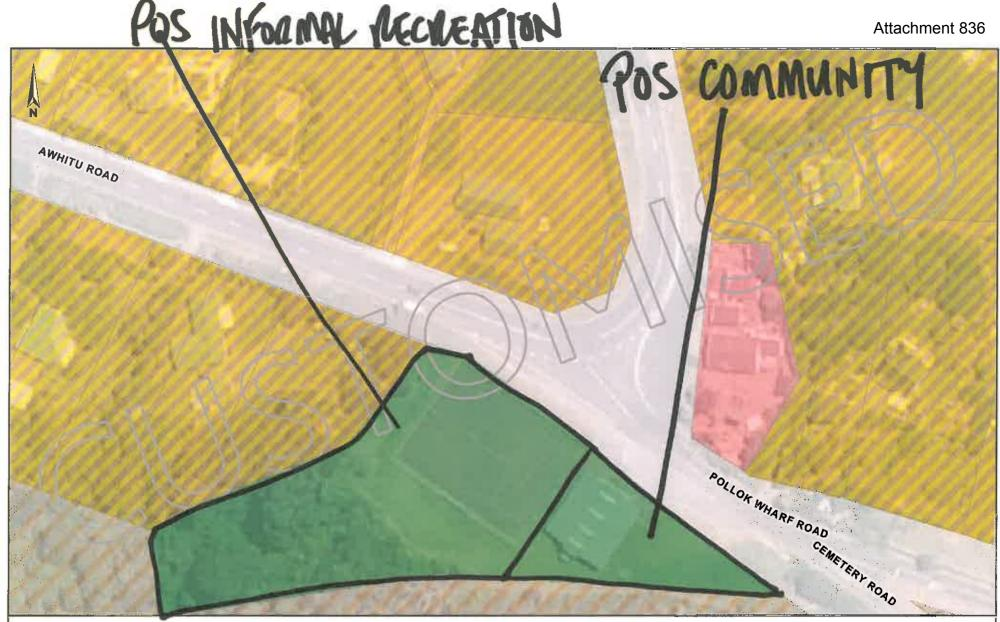
Subject Site (if applicable)	15 Coronation Road, Mangere Bridge
Legal Description (if applicable)	Section 1 SO 55577
Description of change	Change zoning of this to 'Mixed Housing Urban'





Rule or Section of Unitary Plan	MAPS - ZONE
Subject Site (if applicable)	19 Brady Road, Otahuhu
Legal Description (if applicable)	LOT 11 DP 39118 & LOT 1 DP 157444
Description of change	Remove the Built Environment: Additional Subdivision Controls - Beachlands 700m2 from this site





This map/plan is illustrative only and all information should be independently verified on site before taking any action. Copyright Auckland Council. Land Parcel Boundary information from LINZ (Crown Copyright Reserved).

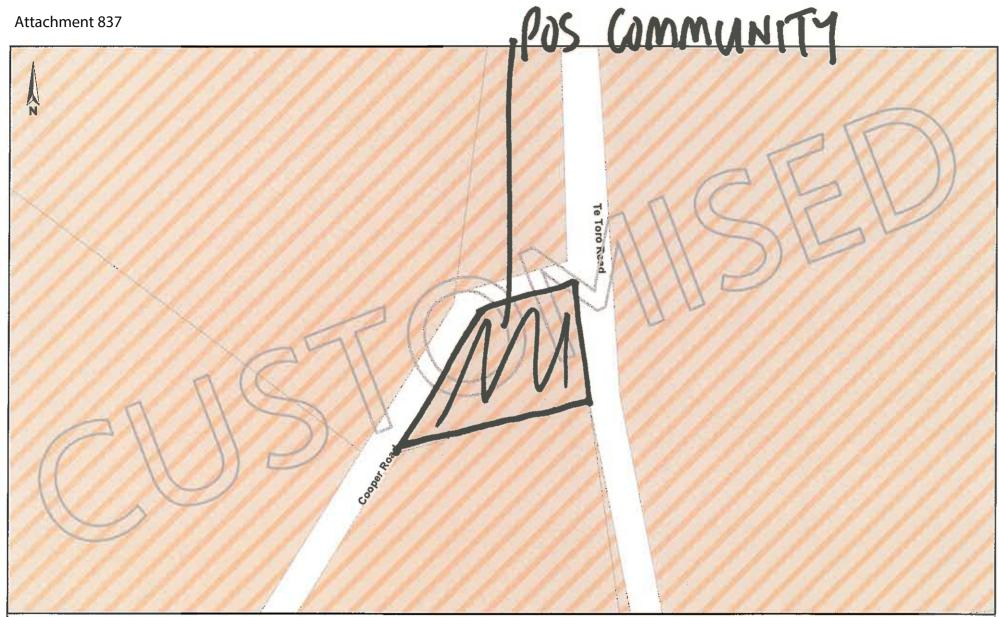
Whilst due care has been taken, Auckland Council gives no warranty as to the accuracy and completeness of any information on this map/plan and accepts in Pollok Hall (PT ALLOT 23 WAITARA PSH BLK V AWHITU S D)

Healthy for any error, omission or use of the information. Height datum: Auckland 1946.

1:1,000 **Auckland Council** 

Plan Created: 21/10/13





This map/plan is illustrative only and all information should be independently verified on site before taking any action.Copyright Auckland Council. Land Parcel Boundary information from LINZ (Crown Copyright Reserved).

Whilst due care has been taken, Auckland Council gives no warranty as to the accuracy and completeness of any information on this map/plan and accepts no liability for any error, omission or use of the information. Height datum: Auckland 1946.

1:2,500

**Auckland Council** 

Plan Created: 21/10/13

Te Toro Hall (Pt Allotment 255A PSH OF Waipipi)





This map/plan is illustrative only and all information should be independently verified on site before taking any action.Copyright Auckland Council. Land Parcel Boundary information from LINZ (Crown Copyright Reserved).

Whilst due care has been taken, Auckland Council gives no warranty as to the accuracy and completeness of any information on this map/plan and accepts no liability for any error, omission or use of the information.

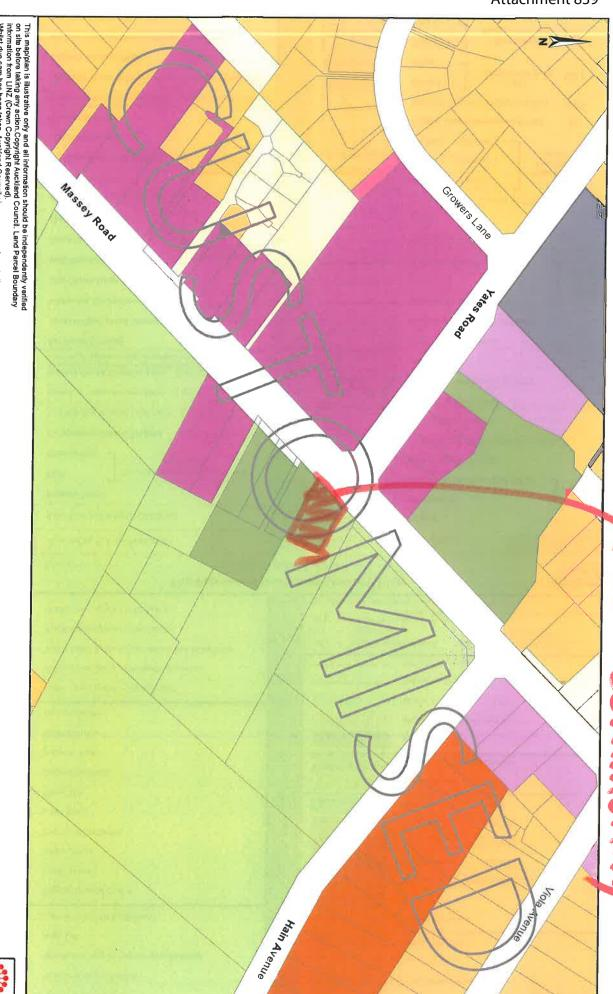
Height datum: Auckland 1946.

1:1,000 Auckland Council

Plan Created: 21/10/13

Waiau Pa Hall - cnr Waiau Pa & McKenzie roads, Pukekohe





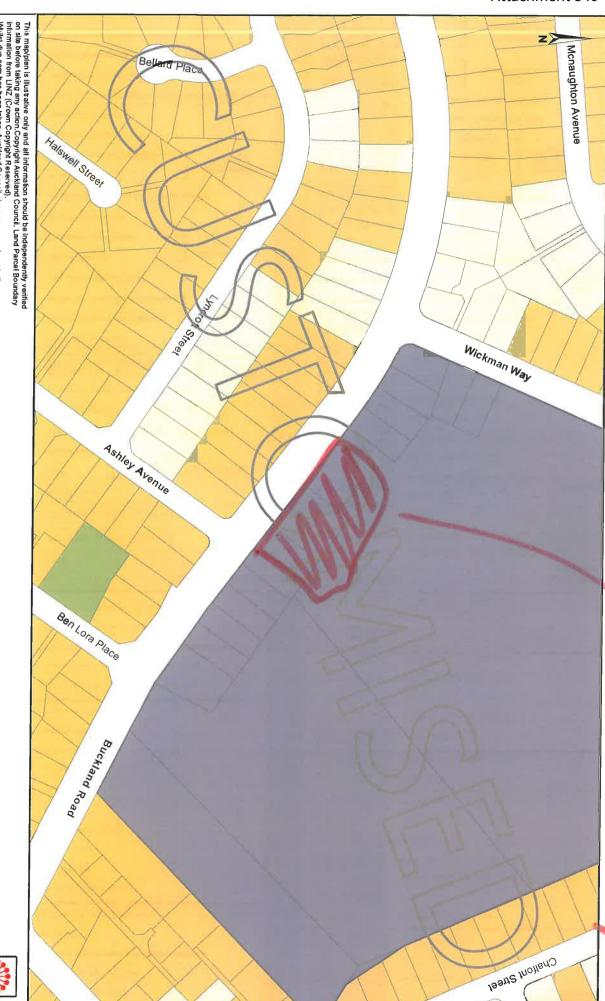
Whilst due care has been taken, Auckland Council gives no warranty as to the accuracy and completeness of any information on this map/plan and accepts no liability for any arror, cmission or use of the information.

Height datum: Auckland 1946.

362 Massey Rd, Mangere East

**Auckland Council** 

Plan Created: 17/10/13

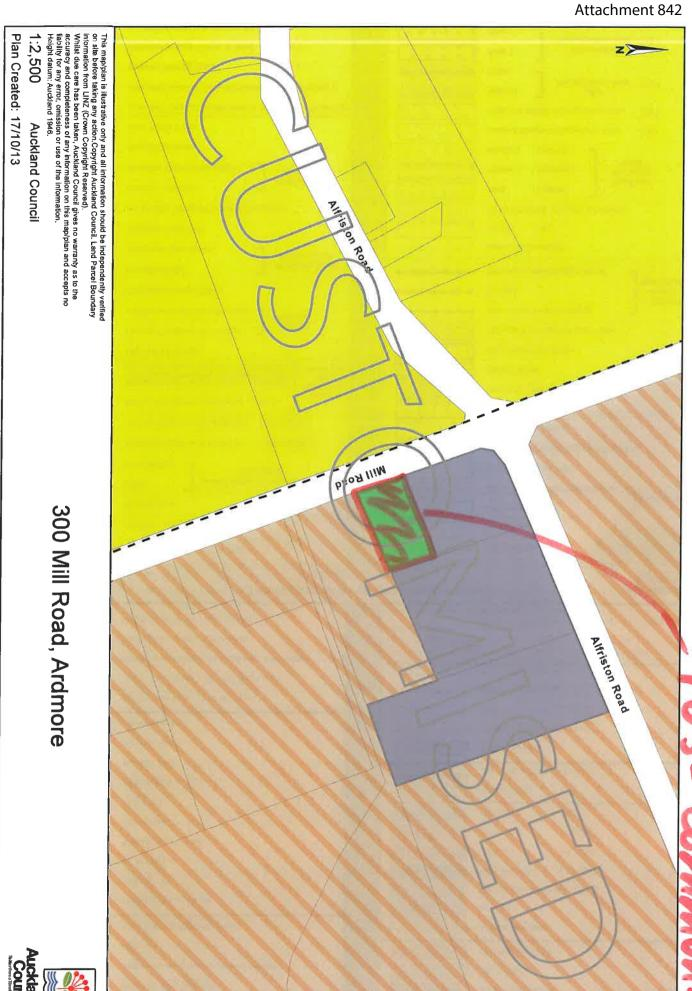


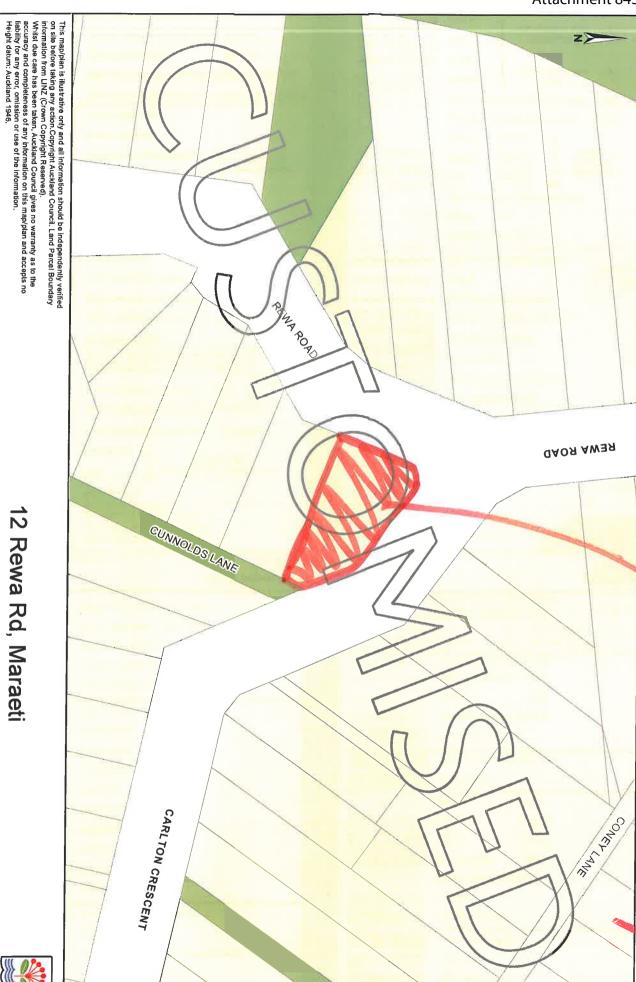
Whitst due care has been taken, Auciliand Council gives no warranty as to the accuracy and completeness of any information on this map/plan and accepts no liability for any error, omission or use of the information.

Height datum: Auckland 1946.

255 Buckland Rd, Mangere East

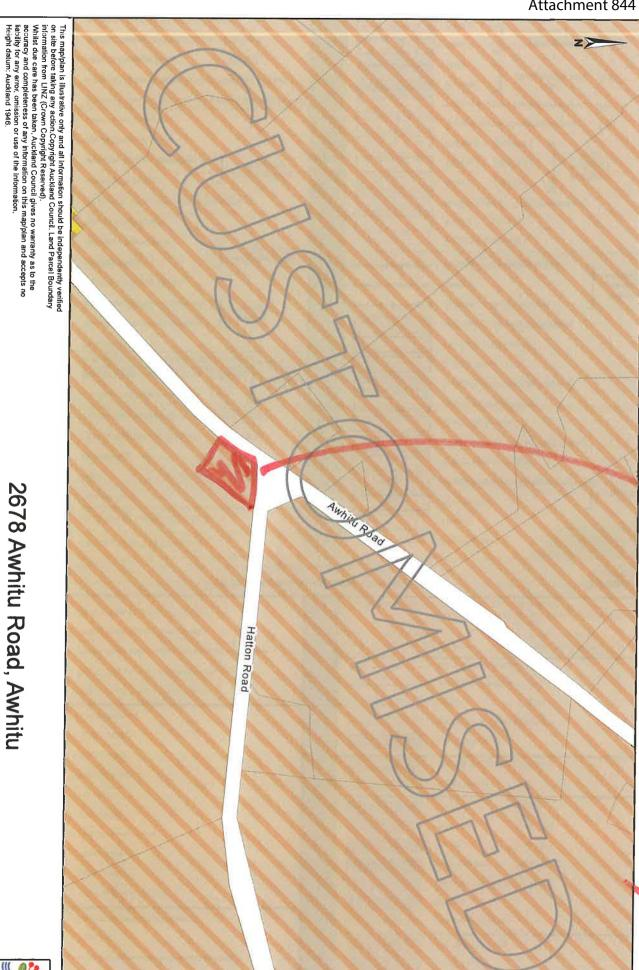






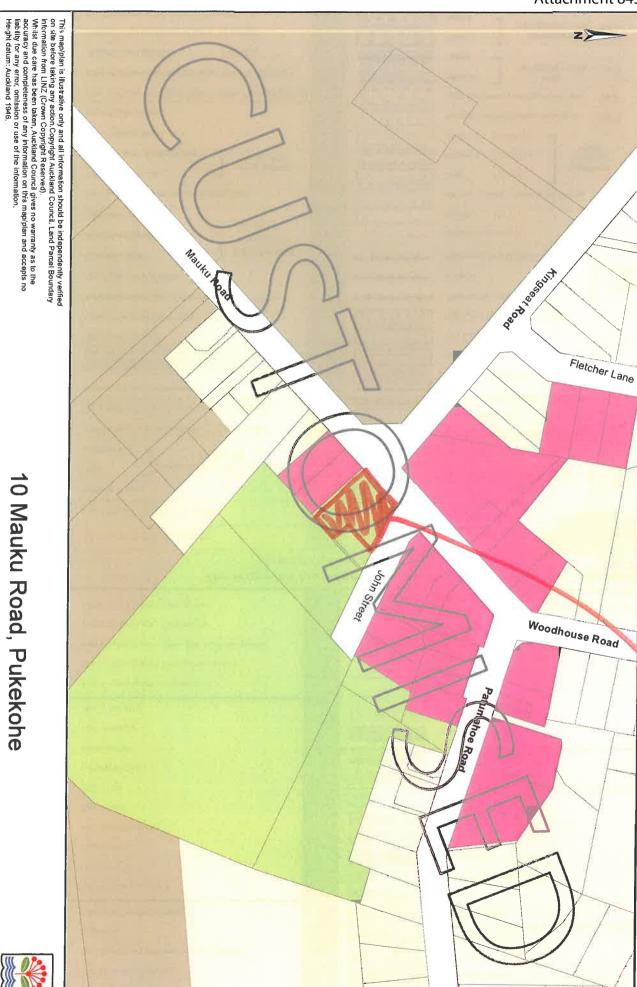
**Auckland Council** 


12 Rewa Rd, Maraeti



**Auckland Council** 

2678 Awhitu Road, Awhitu

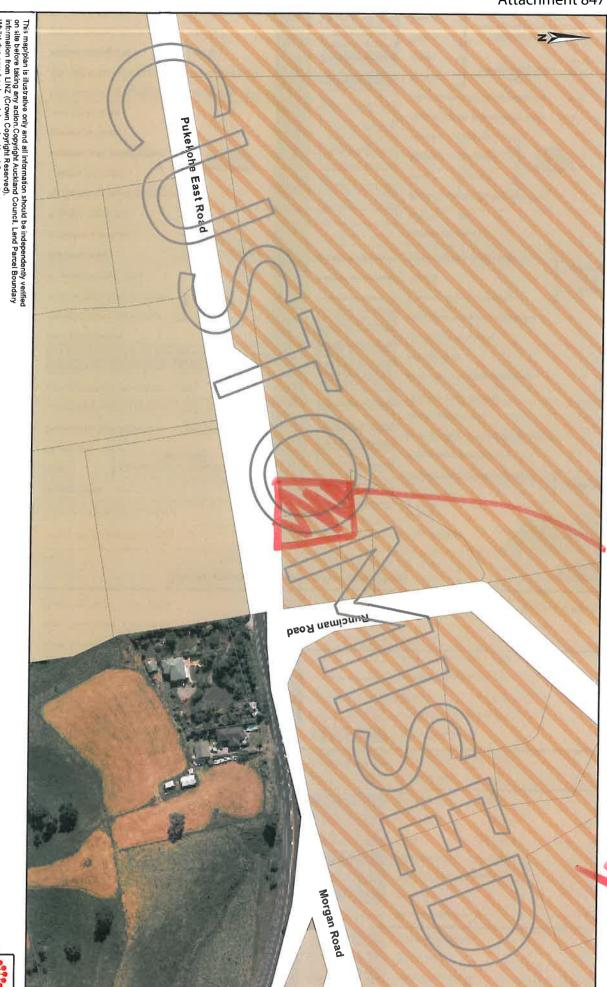




Whilst due care has been taken, Auckland Council gives no warranty as to the accuracy and completeness of any hibrmation on this map/plan and accepts no liability for any error, omission or use of the information.

Height datum: Auckland 1946.

289 Orere Point Road, Orere Point



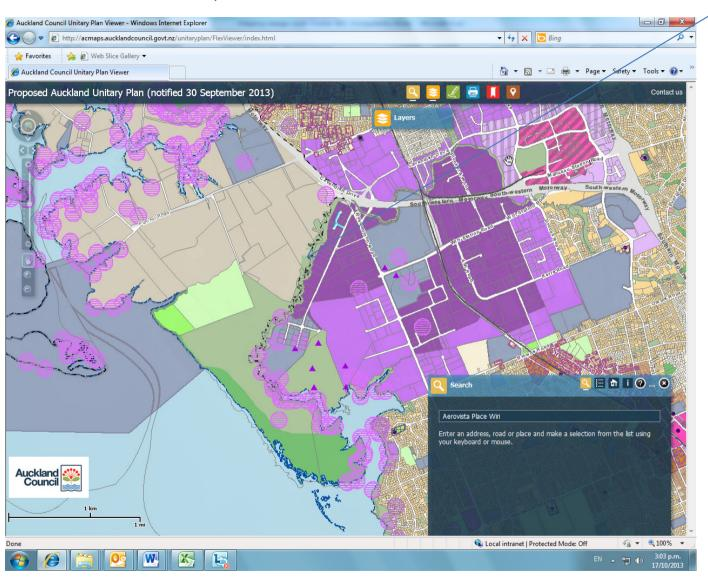
Whist due care has been taken, Auckland Council gives no warranty as to the accuracy and completeness of any information on this map/plan and accepts no liability for any enry, omission or use of the information.

Height datum: Auckland 1946.

233 Pukekohe East Road, Pukekohe

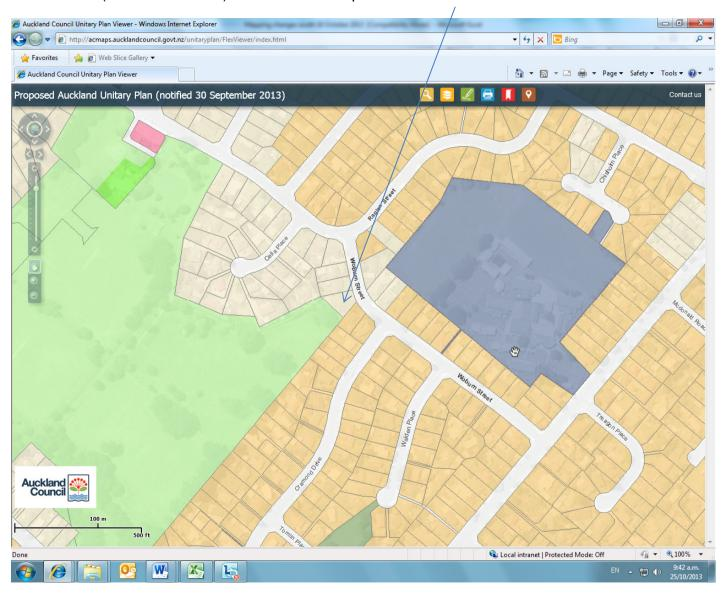
Attachment 848

Aerovista Reserve –western portions of site from Cavendish Drive to Puhinui Reserve be zoned POS Conservation



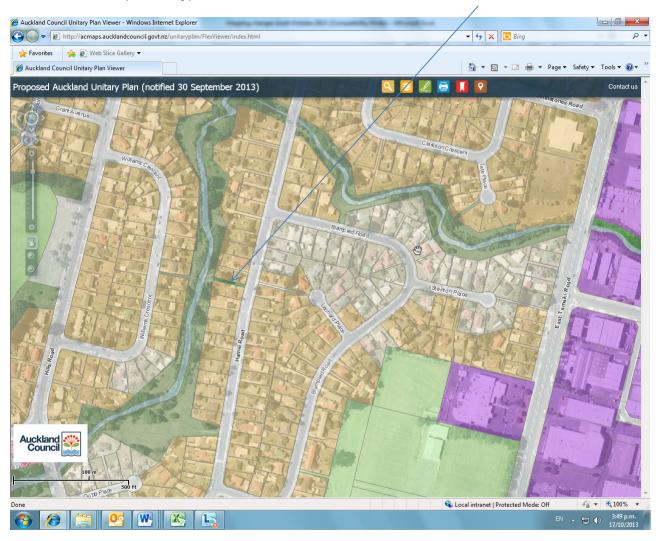
Otara-Papatoetoe LB area – POS map changes

### Aorere Park (7 Woburn Street) - zone to POS Sport and Active Recreation



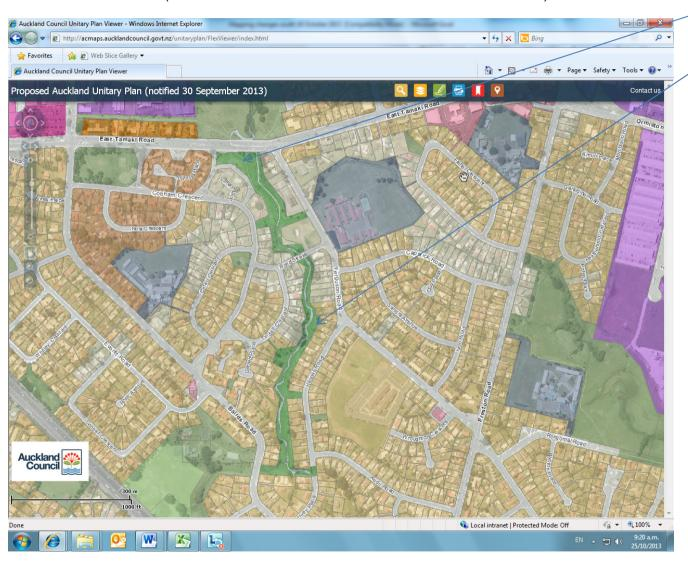
Otara-Papatoetoe LB area – POS map changes

Hamill Reserve (walkway) - zone from POS Conservation to POS Informal Recreation to be consistent with rest of park and values.

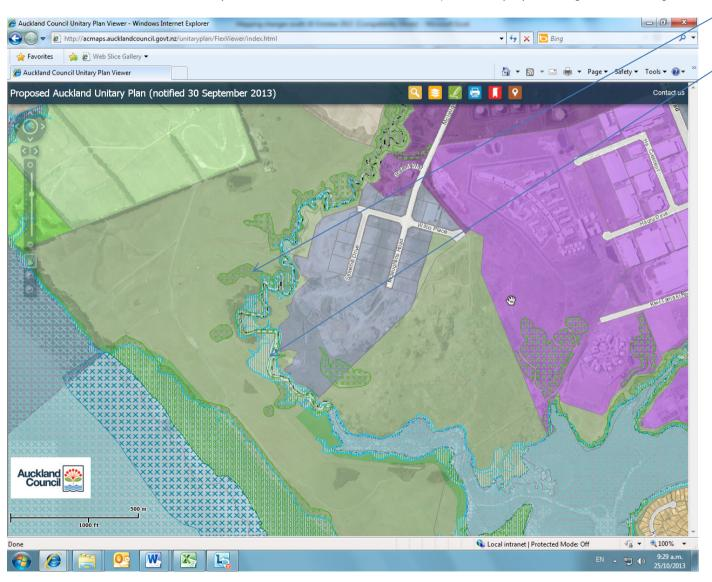


Attachment 851

Otara Creek Reserve (south of East Tamaki Road and south of Bond Street) - zone the entire site POS Informal Recreation

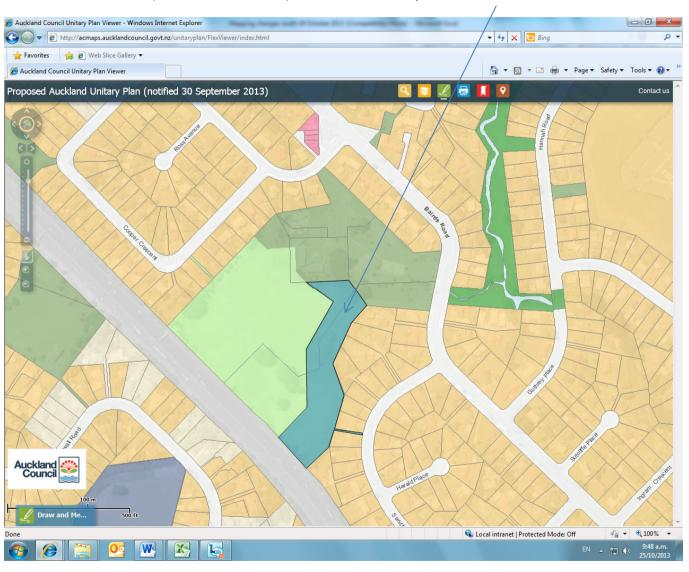


Puhinui Reserve – continue to zone part of the site to POS Conservation (follow the proposed Significant Ecological Areas Land and Marine on the site)

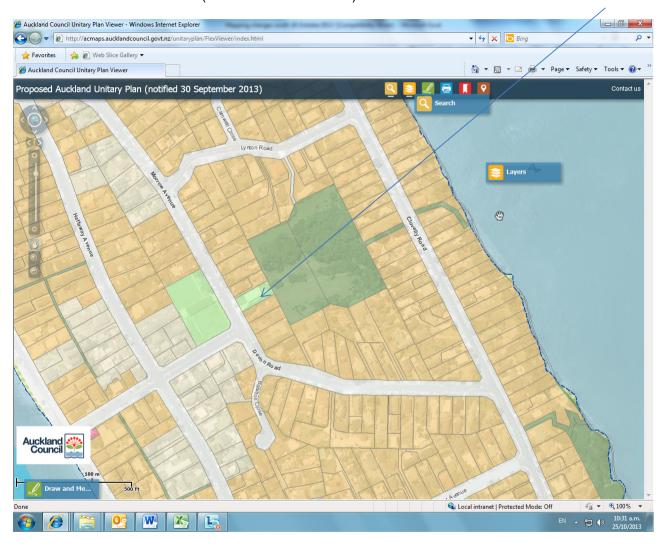


Otara-Papatoetoe LB area – POS map changes

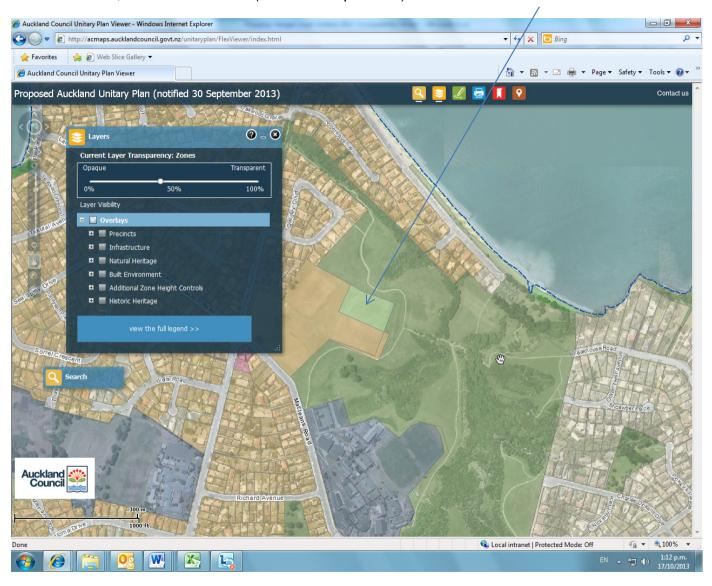
Sandbrook Reserve (261R Bairds Road) – zone to POS Sport and Active Recreation as defined in blue.



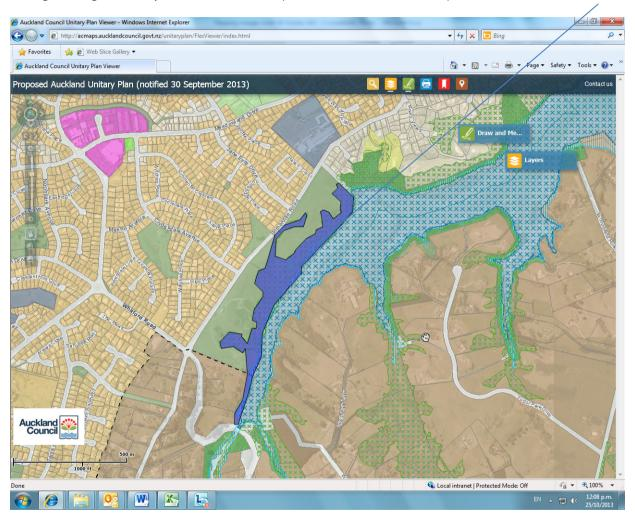
### Bucklands Beach Domain (32R Morrow Avenue) - zone to POS Informal Recreation



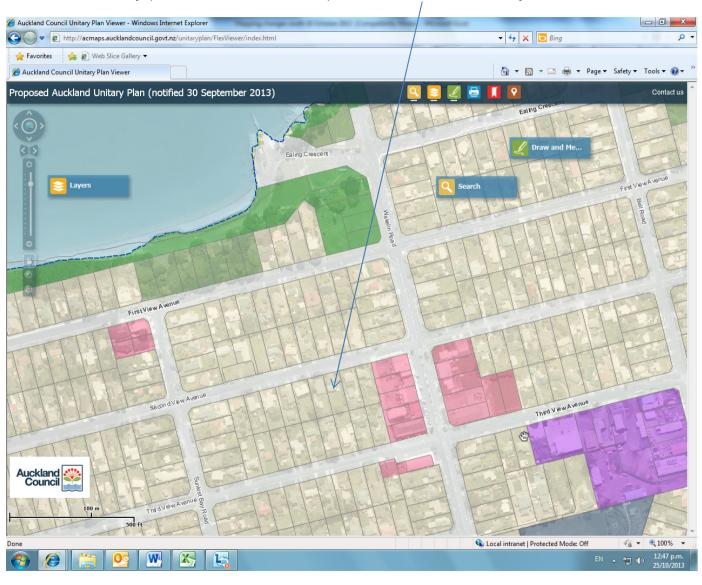
### Macleans Park, Bucklands Beach (67R The Esplanade) - zone to POS Informal Recreation



Mangemangeroa Esplanade Reserve (108 Sommerville Road) – zone to POS Conservation (area in blue)



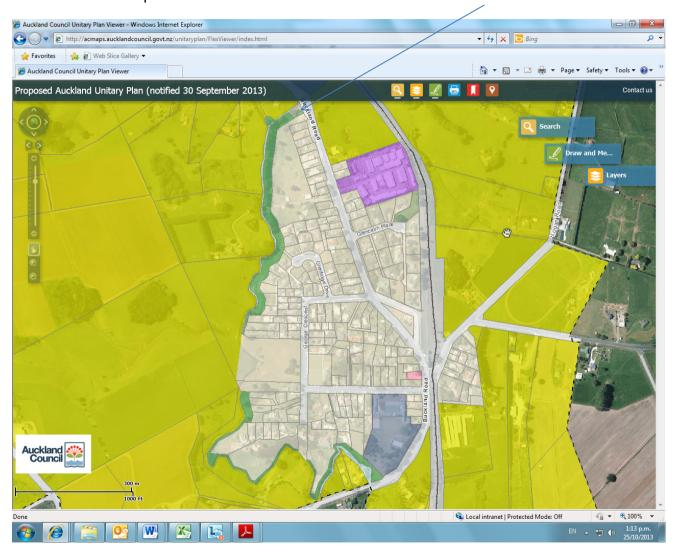
### Beachlands Library (75 Second View Avenue) - zone to POS Community



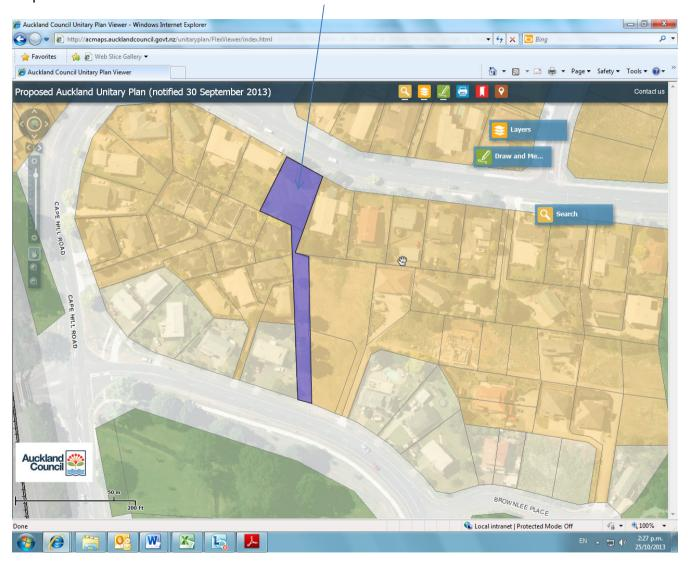
Franklin LB area – POS map changes



### Buckland Road Esplanade Reserve – zone all to POS Informal Recreation



### Cape Hill Link Reserve – zone to POS Informal Recreation



### Clevedon Showgrounds - Monument Road - zone to POS Sport and Active Recreation

